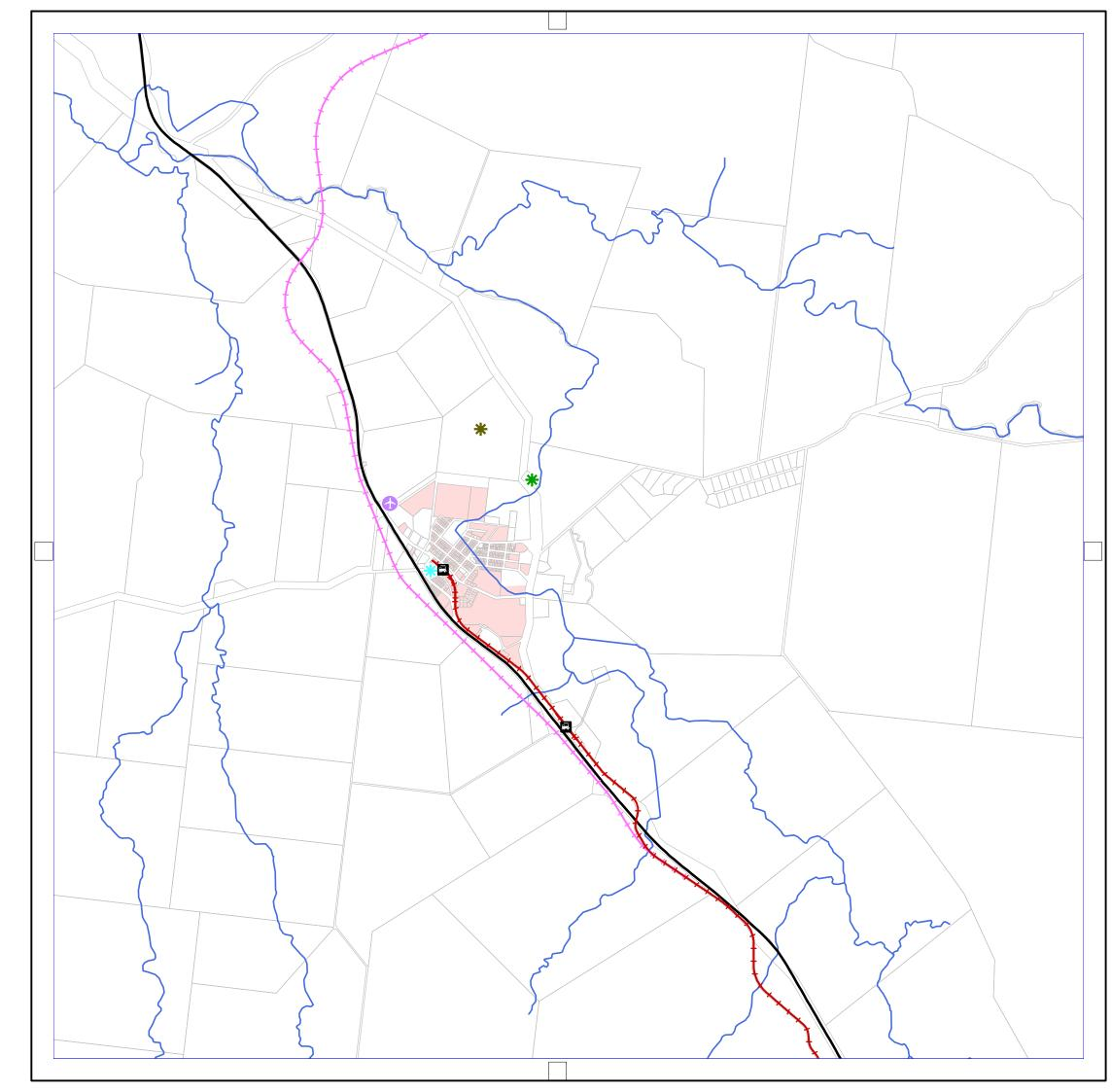


WESTERN DOWNS REGIONAL		Western Downs Regional Council		
		Strategic	Plan	
		Access, Mo Infrastru		
			IIIIastru	
Legend				
	Major Centre		Major Electricity Infrastructure Transmission Corridor	
	District Centre		Major Gas Pipeline Major Oil Pipeline	
	Local Centre		Urban Area	
Ĭ	Rural Settlement		Waterway	
=	Highways Main Road			
	Freight Route		Cadastre	
	Railway Network		Western Downs Regional Council Boundary	
	Future Railway Network			
2	Railway Station			
•	Airport Enterprise Area			
•	Landing Ground			
*	Water Treatment Plant			
*	Sewage Treatment Plant			
*	Waste Station			
*	Power Station			
	Major Substation			
	Major Electricity Infrastructure High Voltage Electricity Line			
	_			
	(C) The	owns Regiona State of Quee	nsland	
DISCLAIMER: Use	ers of the information reco	rded in this docun	d Mines (DNRM) [201 nent (the Information) acce seek professional advice	ept all responsibility
relation to dealings	with property.			
Despite Department of Natural Resources and Mines (DNRM)'s best efforts, DNRM makes no representations or warranties in relation to the Information, and, to the extent permitted by law, exclude or limit all warranties reating to correctness, accuracy, reliability, completeness or currency and all liability for any direct, indirect and consequential costs, losses, damages and expenses incurred in any way (including but not limited to thal arising from negligence) in connection with any use of our reliance on				
	ata supplied by Chenov ticn Analysis September 2		al Planning and Landscap	e Architecture
	Downs Regional Council 2			
Revision 1.0	f Australia 1994 (GDA94)			
	Approx Scale @			Ņ
20				
r	KII0	ometers		
SPM-005.1 SPM-005.2				
	SPM-005.3	, m	SPM-005.4	
	SDM 005			

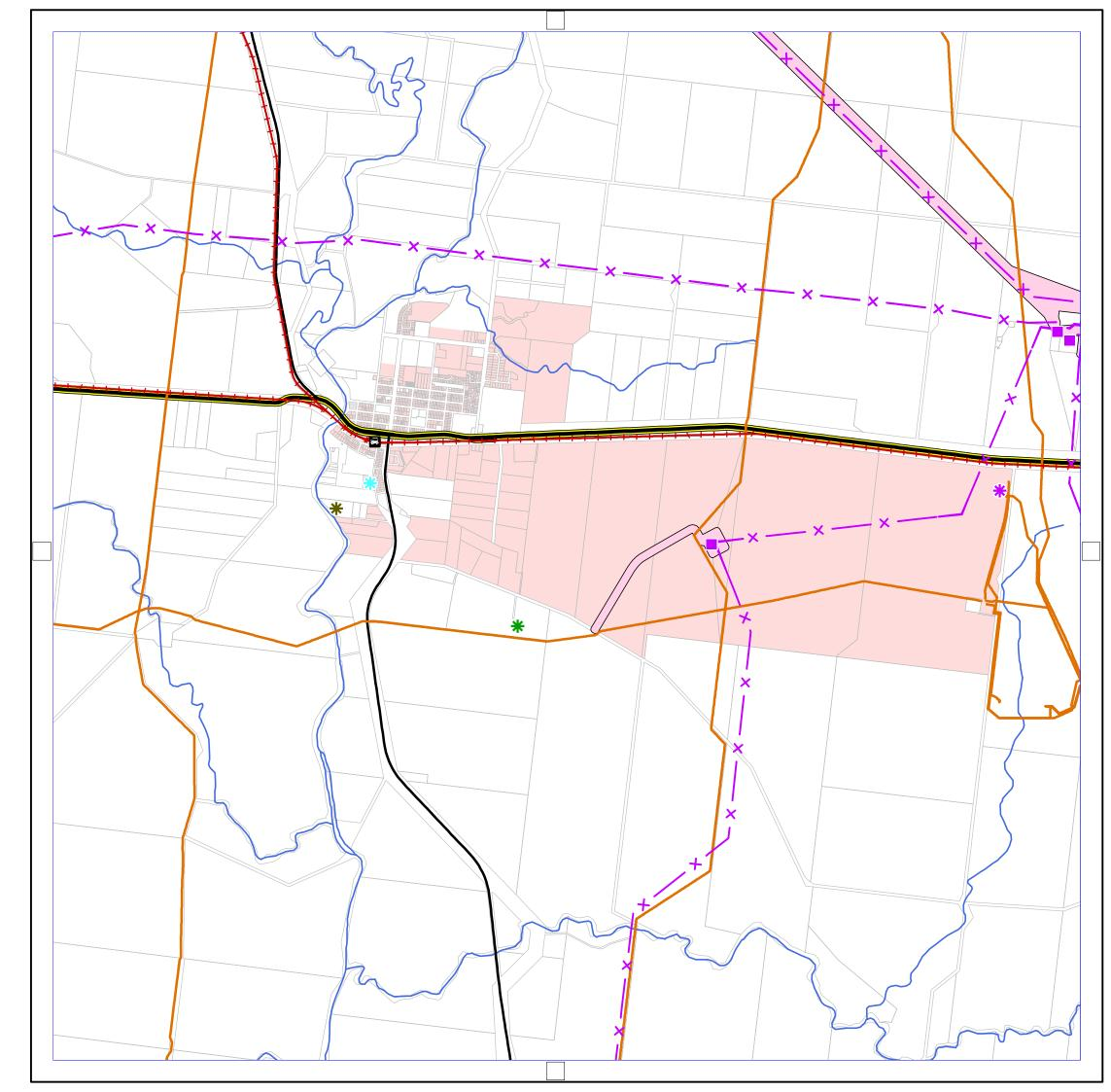
SPM-005



### Western Downs Regional Council Strategic Plan

Legend					
	Highway Main Road	Waterway			
	Freight Route	Cadastre			
+++++	Railway Network	Western Downs Regional Council Boundary			
	Future Rail Network	-			
	Rallway Station				
•	Airport Enterprise Area				
•	Landing Ground				
*	Water Treatment Plant				
*	Sewage Treatment Plant				
*	Waste Station				
*	Power Station				
-	Major Substation				
——	Major Electricity Infrastructure High Voltage Electricity Line				
	Major Electricity Infrastructure Transmission Corridor				
===	Major Gas Pipeline Major Oli Pipeline				
	Urban Area				
	Western Doume Besienel Coursil				
DISCLAIMER: Users and risk associated v	Western Downs Regional Council (C) The State of Queensland Department of Natural Resources and Mines (DNRM) [2019] DISCLAIMER: Users of the information recorded in this document (the Information) accept all responsibility and risk associated with the use of the Information and should seek professional advice in				
Despite Department of representations or wa limit all warranties rel any direct, indirect ar but not limited to that the Information.	relation to dealings with property. Despite Department of Natural Resources and Mines (DNRM)'s best efforts, DNRM makes no representations or warranties in relation to the Information, and, to the extent permitted by law, exclude or limit all warranties relating to correctness, accuracy, reliability, completeness or currency and all liability for any direct, indirect and consequential costs, losses, damages and expenses incurred in any way (including but not limited to that arising from negligence) in connection with any use of our reliance on				
(Vegetation Protectio	ata supplied by Chenoweth Environmental Pla in Analysis September 2010) wns Regional Council 2019	nning and Landscape Architecture			
Date Generated: 2/05/ Revision 1.0	/2019				
Geocentric Datum of A	ustralia 1994 (GDA94) Approx Scale @ A3: 1:50,000	N			
1000	0 1000	2000 m			
	1 Wandoan Chinchilla				

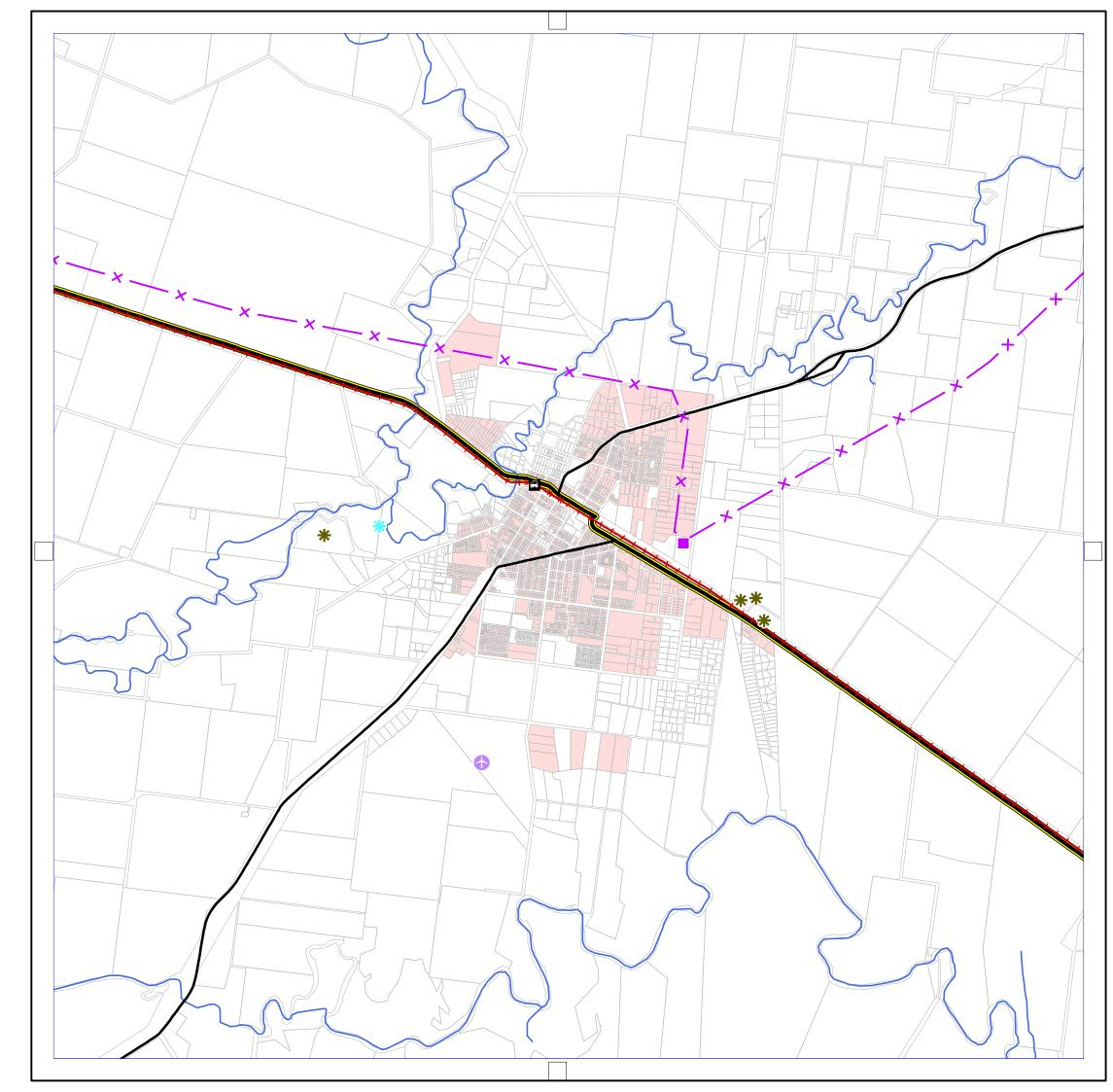
SPM-005 (Wandoan)



### WESTERN DOWNS REGIONAL COUNCIL Strategic Plan

Western Downs Regional Council

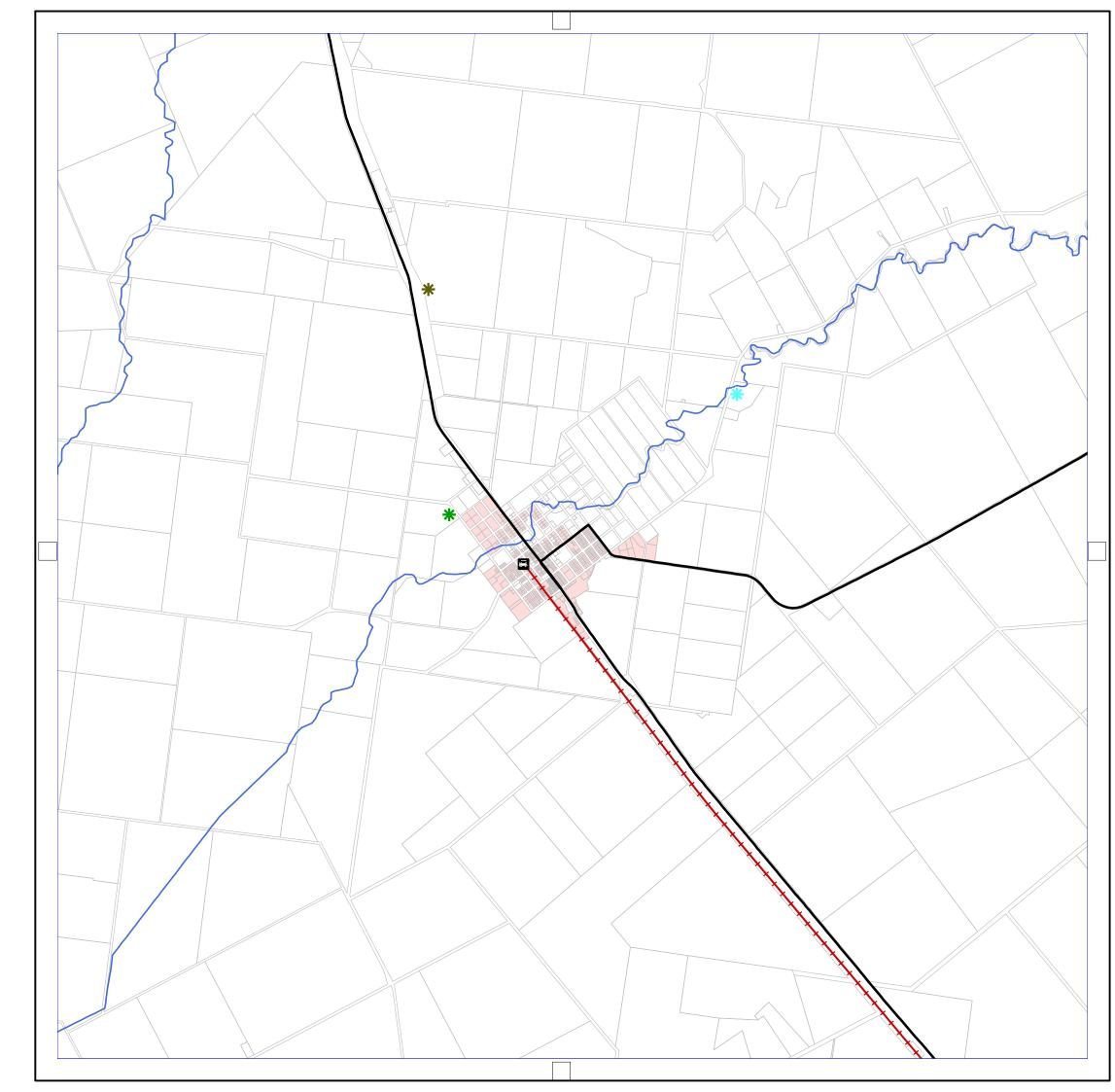
Legend				
	Highway — Main Road		Waterway	
	Freight Route		Cadastre	
+++++	Railway Network		Western Downs i Council Boundar	
+++++	Future Rail Network			1
	Raliway Station			
<b>(</b>	Alrport Enterprise Area			
$\bullet$	Landing Ground			
*	Water Treatment Plant			
*	Sewage Treatment Plant			
*	Waste Station			
*	Power Station			
	Major Substation			
	Major Electricity Infrastructu High Voltage Electricity Line			
	Major Electricity Infrastructu Transmission Corridor	Ire		
	Major Gas Pipeline Major Oli Pipeline			
	Urban Area			
DISCLAIMER: Users and risk associated v relation to dealings w Despite Department of representations or we limit all warranties rel any direct, indirect ar but not limited to that the Information. Base data includes d	of Natural Resources and Mines (D arranties in relation to the Informat ating to correctness, accuracy, rel id consequential costs, losses, dal arising from negligence) in connec ata supplied by Chenoweth Enviro	Queenslam es and Mine document (th should seek p NNRM)'s best ion, and, to th iability, comple mages and ex tion with any	ed s (DNRM) [2019] e Information) accept rorfessional advice in efforts, DNRM makes e extent permitted by eteness or currency a penses incurred in ar use of our reliance or	all responsibility no law, exclude or ind all liability for y way (including
Copyright Western Do	n Analysis September 2010) wns Regional Council 2019			
Date Generated: 2/05/ Revision 1.0 Geocentric Datum of A				
1000	Approx Scale @ A3: 1:5 0 1	0,000 000	2000 m	N
	1 Wandoan Miles 3	-	2 andowae	
	SPM-005	(Miles)		



	Regional Council
WESTERN DOWNS REGIONAL COUNCIL	Strategic Plan

Western Downs

Legend		
	Highway Main Road	Waterway
	) Freight Route	Cadastre
+++++	Railway Network	Western Downs Regional Council Boundary
++++++	Future Rail Network	-
	Rallway Station	
•	Airport Enterprise Area	
•	Landing Ground	
*	Water Treatment Plant	
*	Sewage Treatment Plant	
*	Waste Station	
*	Power Station	
•	Major Substation	
	Major Electricity Infrastructure High Voltage Electricity Line	
	Major Electricity Infrastructure Transmission Corridor	
	Major Gas Pipeline Major Oli Pipeline	
	Urban Area	
DISCLAIMER: Users and risk associated relation to dealings w Despite Department representations or w limit all warranties re any direct, indirect an but not limited to that the Information. Base data includes of	of Natural Resources and Mines (DNRM)'s best arranties in relation to the Information, and, to th lating to correctness, accuracy, reliability, comp nd consequential costs, losses, damages and e arising from negligence) in connection with any lata supplied by Chenoweth Environmental Plan	nd es (DNRM) [2019] he Information) accept all responsibility professional advice in efforts, DNRM makes no he extent permitted by law, exclude or leteness or currency and all liability for xpenses incurred in any way (including use of our reliance on
	on Analysis September 2010) wns Regional Council 2019	
Revision 1.0	ustralia 1994 (GDA94)	
1000	Approx Scale @ A3: 1:50,000 0 1000	2000 m
	3	2 Dalby
	SPM-005 (Chinchilla	I)



	Regional Council
WESTERN DOWNS REGIONAL COUNCIL	Strategic Plan
	-

Access, Mobility & Infrastructure

Western Downs

	Highway Main Road	- Waterway	
	Freight Route	Cadastre	
+++++	Railway Network	Western Downs Regional Council Boundary	
	Future Rail Network		
	Rallway Station		
<b>4</b>	Airport Enterprise Area		
•	Landing Ground		
*	Water Treatment Plant		
*	Sewage Treatment Plant		
*	Waste Station		
*	Power Station		
-	Major Substation		
	Major Electricity Infrastructure High Voltage Electricity Line		
	Major Electricity Infrastructure Transmission Corridor		
	Major Gas Pipeline Major Oli Pipeline		
	Urban Area		
Western Downs Regional Council (C) The State of Queensland   Department of Natural Resources and Mines (DNRM) [2019]   DISCLAIMER: Users of the information recorded in this document (the Information) accept all responsibility and risk associated with the use of the Information and should seek professional advice in relation to dealings with property.   Despite Department of Natural Resources and Mines (DNRM)'s best efforts, DNRM makes no representations or warranties in relation to the Information, and, to the extent permitted by law, exclude or limit all warranties relating to correctness, accuracy, reliability, completeness or currency and all liability for any direct, indirect and consequential costs, losses, damages and expenses incurred in any way (including but not limited to that arising from negligence) in connection with any use of our reliance on the Information.			
	data averaliad by Changeweth Environmental Di	anim and I and an Arabita stars	
Base data includes (Vegetation Protection	data supplied by Chenoweth Environmental Pla on Analysis September 2010) owns Regional Council 2019	anning and Landscape Architecture	
Base data includes (Vegetation Protection Copyright Western Do Date Generated: 2/05 Revision 1.0	on Analysis September 2010) owns Regional Council 2019 5/2019	anning and Landscape Architecture	
Base data includes ( (Vegetation Protection) Copyright Western Do Date Generated: 2/05 Revision 1.0 Geocentric Datum of <i>J</i>	on Analysis September 2010) owns Regional Council 2019	anning and Landscape Architecture	
Base data includes (Vegetation Protection Copyright Western Do Date Generated: 2/05 Revision 1.0	on Analysis September 2010) wws Regional Council 2019 5/2019 Australia 1994 (GDA94)		

SPM-005 (Jandowae)



# WESTERN DOWNS REGIONAL

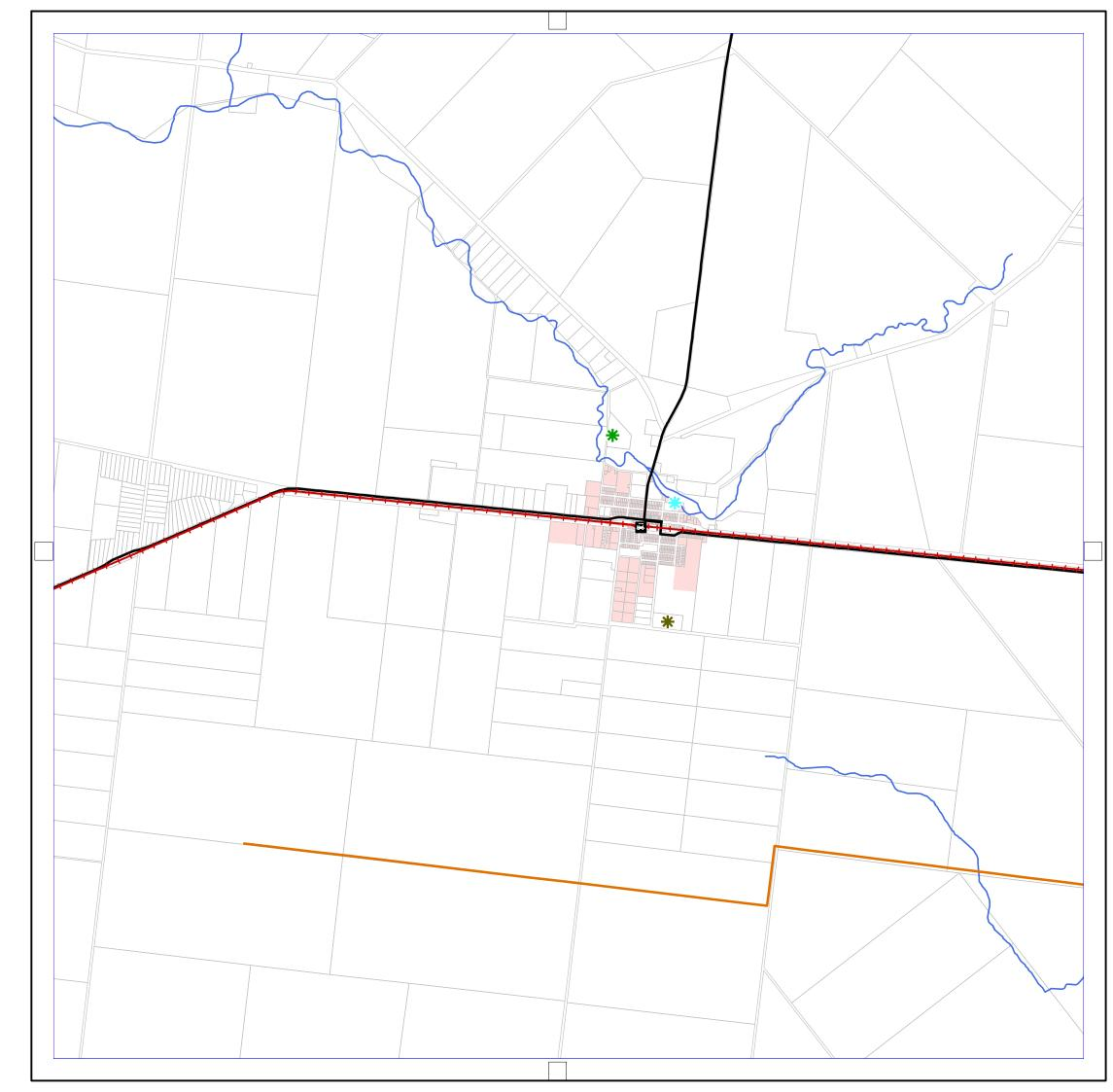
#### Western Downs Regional Council

Strategic Plan

#### Access, Mobility & Infrastructure

Legend				
	■ Highway • Main Road	Waterway		
	Freight Route	Cadastre		
+++++	Railway Network	Western Downs Regional Council Boundary		
+++++	Future Rail Network			
	Rallway Station			
	Airport Enterprise Area			
•	Landing Ground			
*	Water Treatment Plant			
*	Sewage Treatment Plant			
*	Waste Station			
*	Power Station			
•	Major Substation			
	Major Electricity Infrastructure High Voltage Electricity Line			
	Major Electricity Infrastructure Transmission Corridor			
	Major Gas Pipeline			
	Major Oli Pipeline Urban Area			
Dep	Western Downs Regional Co (C) The State of Queensla artment of Natural Resources and Min	nd		
and risk associated	Department of Natural Resources and Mines (DNRM) [2019] DISCLAIMER: Users of the information recorded in this document (the Information) accept all responsibility and risk associated with the use of the Information and should seek professional advice in relation to dealings with property.			
Despite Department representations or w	of Natural Resources and Mines (DNRM)'s best varranties in relation to the Information, and, to the	he extent permitted by law, exclude or		
representations or warranties in relation to the Information, and, to the extent permitted by law, exclude or limit all warranties relating to correctness, accuracy, reliability, completeness or currency and all liability for any direct, indirect and consequential costs, losses, damages and expenses incurred in any way (including but not limited to that arising from negligence) in connection with any use of our reliance on				
but not limited to that	ind consequential costs, losses, damages and e	xpenses incurred in any way (including		
but not limited to tha the Information. Base data includes	nd consequential costs, losses, damages and e t arising from negligence) in connection with any data supplied by Chenoweth Environmental Plar	xpenses incurred in any way (including use of our reliance on		
but not limited to tha the Information. Base data includes (Vegetation Protecti Copyright Western Do	nd consequential costs, losses, damages and e t arising from negligence) in connection with any data supplied by Chenoweth Environmental Plar on Analysis September 2010) owns Regional Council 2019	xpenses incurred in any way (including use of our reliance on		
but not limited to tha the Information. Base data includes (Vegetation Protecti Copyright Western Do Date Generated: 2/05 Revision 1.0	nd consequential costs, losses, damages and e t arising from negligence) in connection with any data supplied by Chenoweth Environmental Plar on Analysis September 2010) owns Regional Council 2019	xpenses incurred in any way (including use of our reliance on		
but not limited to tha the Information. Base data includes (Vegetation Protecti Copyright Western Do Date Generated: 2/05 Revision 1.0 Geocentric Datum of	Ind consequential costs, losses, damages and e t arising from negligence) in connection with any data supplied by Chenoweth Environmental Plar on Analysis September 2010) owns Regional Council 2019 5/2019 Australia 1994 (GDA94) Approx Scale @ A3: 1:50,000	xpenses incurred in any way (including r use of our reliance on nning and Landscape Architecture		
but not limited to tha the Information. Base data includes (Vegetation Protecti Copyright Western Do Date Generated: 2/05 Revision 1.0	nd consequential costs, losses, damages and e t arising from negligence) in connection with any data supplied by Chenoweth Environmental Plar on Analysis September 2010) owns Regional Council 2019 5/2019 Australia 1994 (GDA94)	xpenses incurred in any way (including r use of our reliance on nning and Landscape Architecture		
but not limited to tha the Information. Base data includes (Vegetation Protecti Copyright Western Do Date Generated: 2/05 Revision 1.0 Geocentric Datum of	Ind consequential costs, losses, damages and e t arising from negligence) in connection with any data supplied by Chenoweth Environmental Plar on Analysis September 2010) owns Regional Council 2019 5/2019 Australia 1994 (GDA94) Approx Scale @ A3: 1:50,000 0 1000	xpenses incurred in any way (including r use of our reliance on nning and Landscape Architecture		

SPM-005 (Dalby)

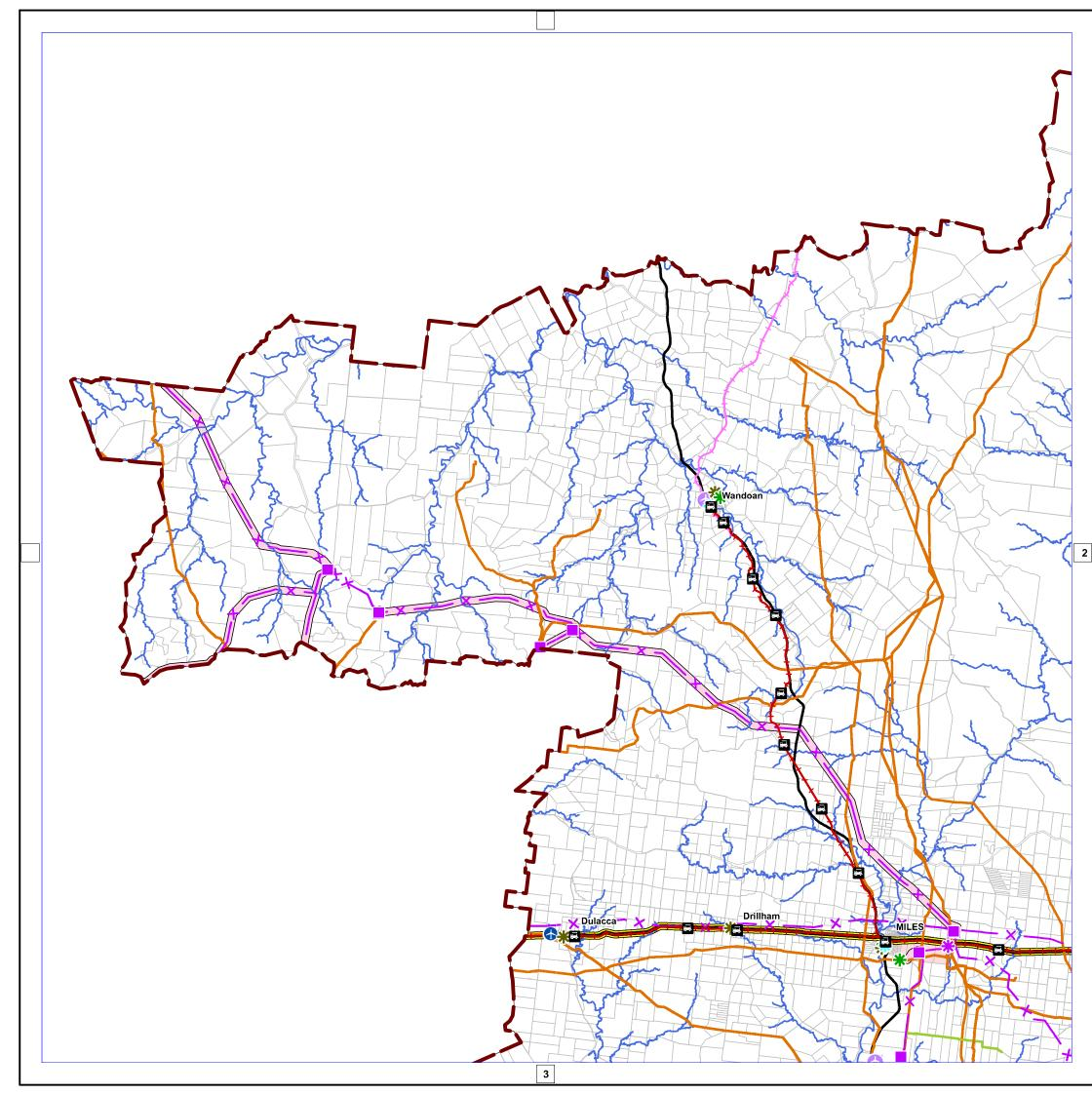


### WESTERN DOWNS REGIONAL COUNCIL

Western Downs Regional Council

Strategic Plan

Legend				
	Highway Main Road	Waterway		
	) Freight Route	Cadastre		
++++++	Railway Network	Western Downs Regional Council Boundary		
$\rightarrow \rightarrow \rightarrow \rightarrow$	Future Rail Network	-		
	Rallway Station			
6	Airport Enterprise Area			
•	Landing Ground			
*	Water Treatment Plant			
*	Sewage Treatment Plant			
*	Waste Station			
*	Power Station			
-	Major Substation			
	Major Electricity Infrastructure High Voltage Electricity Line			
	Major Electricity Infrastructure Transmission Corridor			
=	Major Gas Pipeline Major Oli Pipeline			
	Urban Area			
DISCLAIMER: Users and risk associated relation to dealings w Despite Department representations or w limit all warranties re any direct, indirect an but not limited to that the Information. Base data includes of	Western Downs Regional Council (C) The State of Queensland   Department of Natural Resources and Mines (DNRM) [2019]   DISCLAIMER: Users of the information recorded in this document (the Information) accept all responsibility and risk associated with the use of the Information and should seek professional advice in relation to dealings with property.   Despite Department of Natural Resources and Mines (DNRM)'s best efforts, DNRM makes no representations or warranties in relation to the Information, and, to the extent permitted by law, exclude or limit all warranties relating to correctness, accuracy, reliability, completeness or currency and all liability for any direct, indirect and consequential costs, losses, damages and expenses incurred in any way (including but not limited to that arising from negligence) in connection with any use of our reliance on the Information.   Base data includes data supplied by Chenoweth Environmental Planning and Landscape Architecture			
Copyright Western Do	on Analysis September 2010) wns Regional Council 2019			
Date Generated: 2/05 Revision 1.0 Geocentric Datum of A	/2019 Australia 1994 (GDA94)			
1000	Approx Scale @ A3: 1:50,000 0 1000	2000 m		
	1 <sup>Wandoan</sup> Chinchilla 3 5PM-005 (Tara)	2 andowae Dalby		

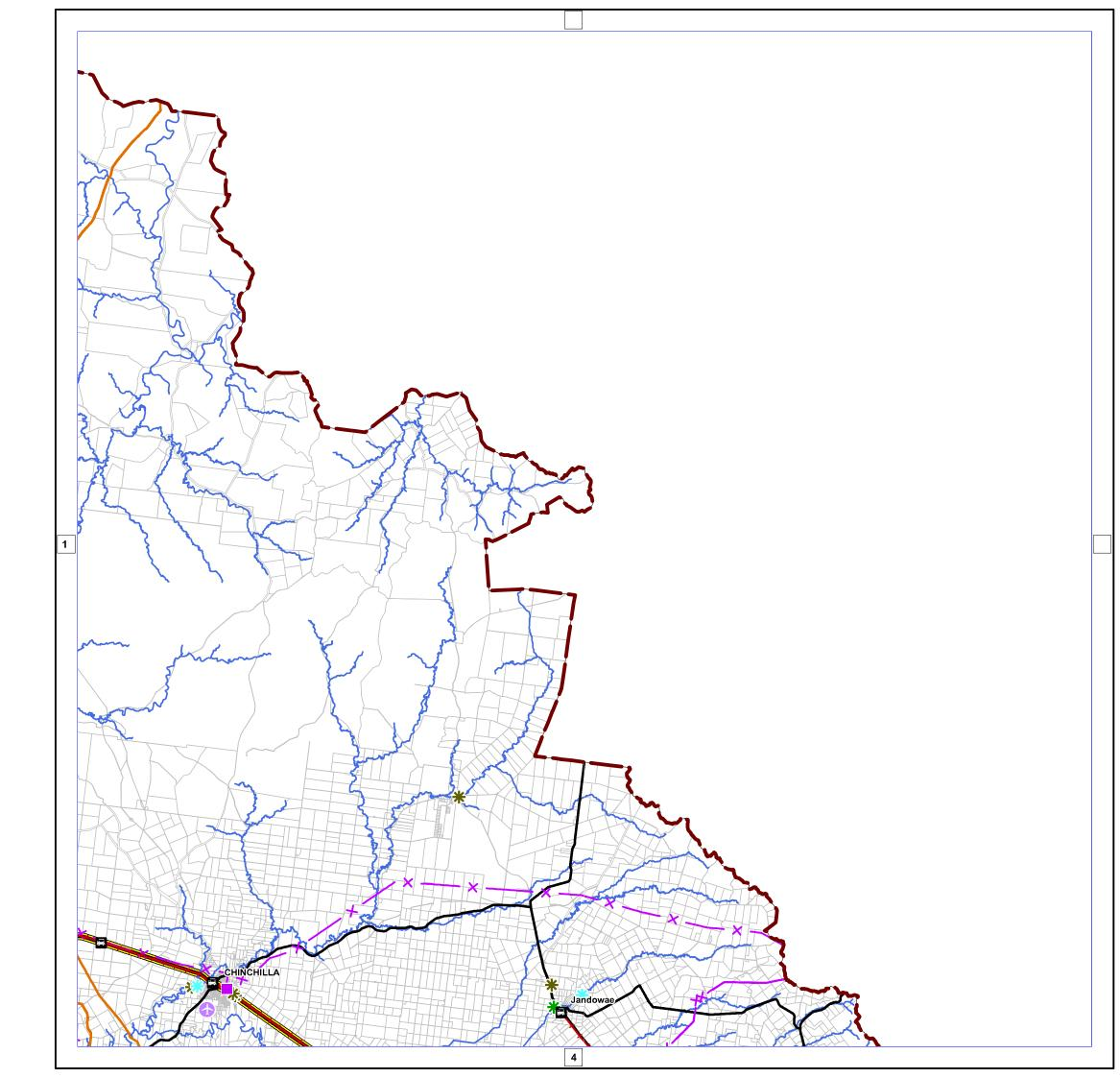


# WESTERN DOWNS REGIONAL COUNCIL

Western Downs Regional Council

Strategic Plan

Legend			
Highway Main Roa	d		
Freight Ro	pute	Cadastre	
HIH Railway N	letwork	Western Downs Regional Council Boundary	
Future Ra	il Network		
Rallway S	tation		
Airport En	terprise Area		
🚯 Landing G	Fround		
🔆 Water Tre	atment Plant		
* Sewage T	reatment Plant		
* Waste Sta	ation		
* Power Sta	ation		
Major Sut	estation		
	ctricity Infrastructure age Electricity Line		
	ctricity infrastructure sion Corridor		
Major Gas Pipeline			
Major Oli Urban Are	-		
Western Downs Regional Council (C) The State of Queensland   Department of Natural Resources and Mines (DNRM) [2019]   DISCLAIMER: Users of the information recorded in this document (the Information) accept all responsibility and risk associated with the use of the Information and should seek professional advice in relation to dealings with property.   Despite Department of Natural Resources and Mines (DNRM)'s best efforts, DNRM makes no representations or warranties in relation to the Information, and, to the extent permitted by law, exclude or limit all warranties relating to correctness, accuracy, reliability, completeness or currency and all liability for any direct, indirect and consequential costs, losses, damages and expenses incurred in any way (including but not limited to that arising from negligence) in connection with any use of our reliance on the Information.   Base data includes data supplied by Chenoweth Environmental Planning and Landscape Architecture			
(Vegetation Protection Analysis September 2010) Copyright Western Downs Regional Council 2019 Date Generated: 2/05/2019			
Revision 1.0 Geocentric Datum of Australia 1994			
	x Scale @ A3: 1:500,000 12 14 16 18 20 22	1	
	1 Wandoan Willes Chinchills 3 SPM-005.1	Jandowae Dally 4	

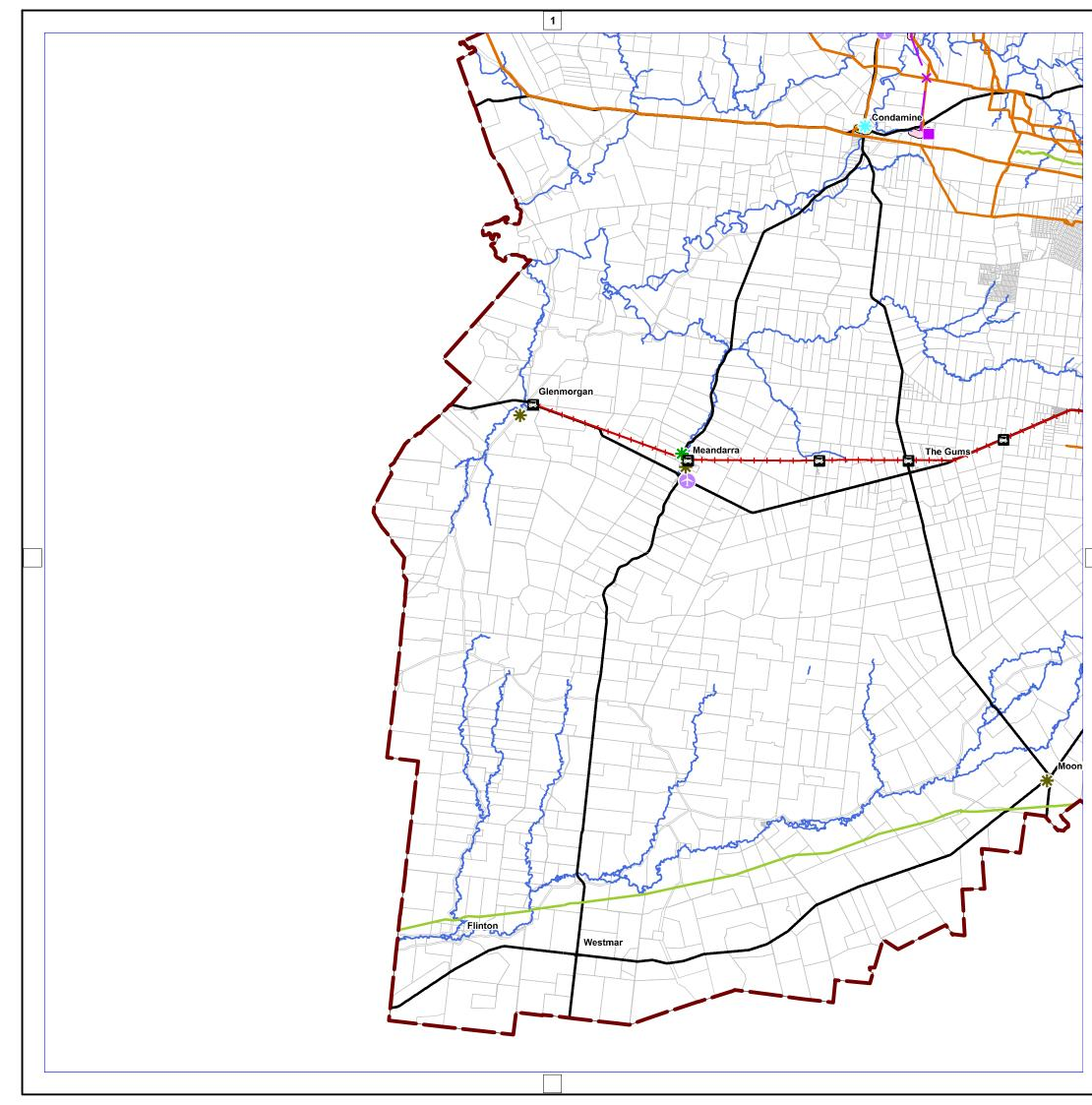


### WESTERN DOWNS REGIONAL COUNCIL

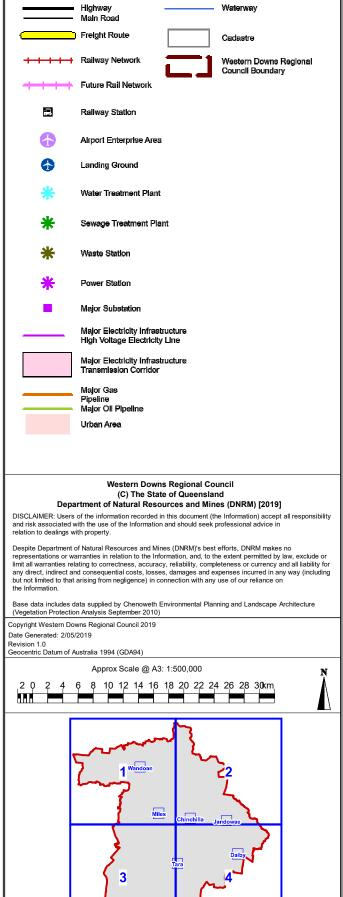
Western Downs Regional Council

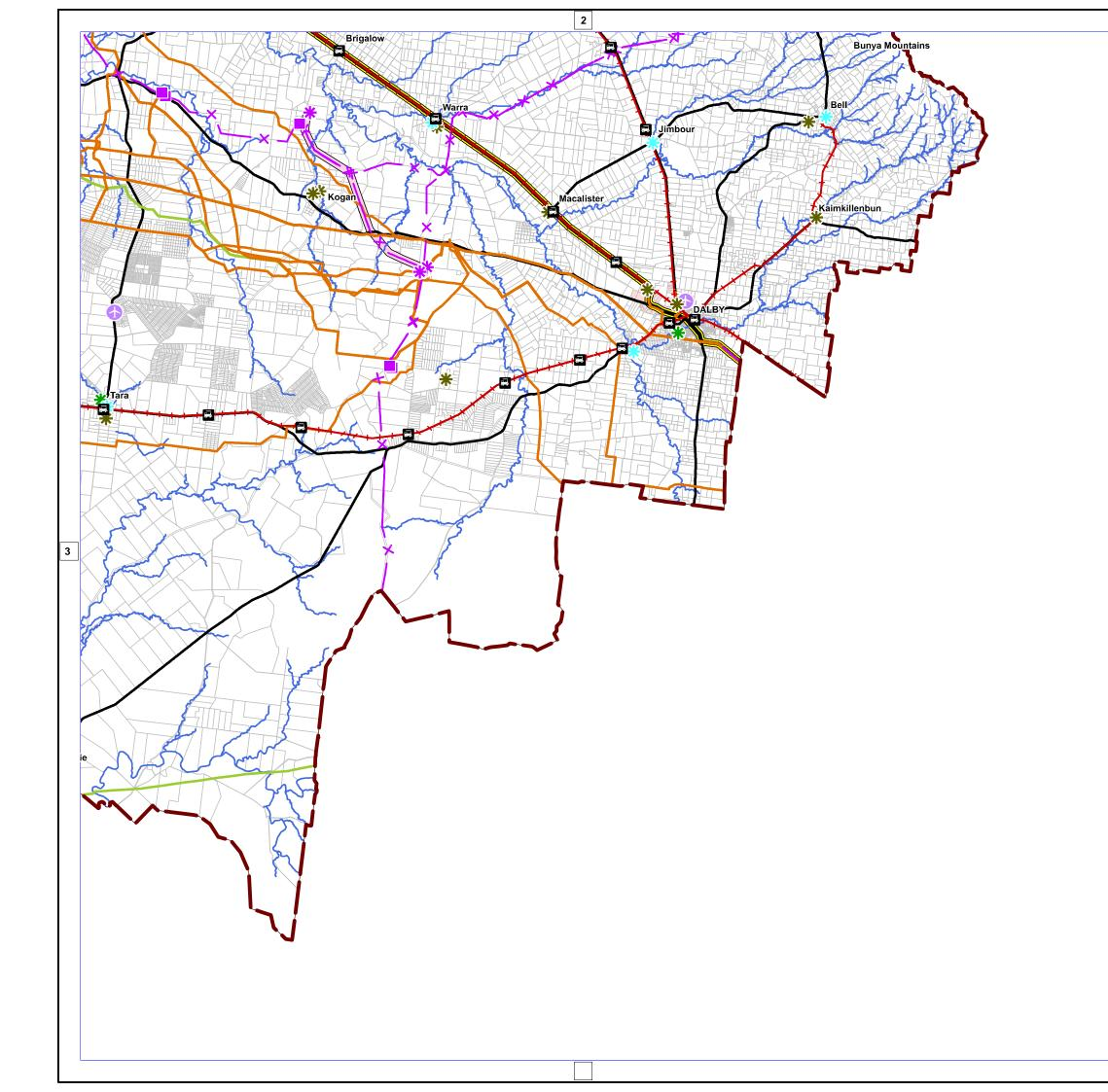
Strategic Plan

Legend				
	Highway Main Road	Waterway		
	) Freight Route	Cadastre		
++++++	Railway Network	Western Downs Regional Council Boundary		
+++++	Future Rail Network			
B	Raliway Station			
•	Airport Enterprise Area			
•	Landing Ground			
*	Water Treatment Plant			
*	Sewage Treatment Plant			
*	Waste Station			
*	Power Station			
-	Major Substation			
—	Major Electricity Infrastructure High Voltage Electricity Line			
	Major Electricity Infrastructure Transmission Corridor			
	Major Gas Pipeline Major Oli Pipeline			
	Urban Area			
	Western Downs Regional Co	uncil		
DISCLAIMER: Users	(C) The State of Queensla artment of Natural Resources and Min of the information recorded in this document (t	nd nes (DNRM) [2019] he Information) accept all responsibility		
relation to dealings w Despite Department representations or w limit all warranties re any direct, indirect a but not limited to that the Information.	and risk associated with the use of the Information and should seek professional advice in relation to dealings with property. Despite Department of Natural Resources and Mines (DNRM)'s best efforts, DNRM makes no representations or warranties in relation to the Information, and, to the extent permitted by law, exclude or limit all warranties relating to correctness, accuracy, reliability, completeness or currency and all liability for any direct, indirect and consequential costs, losses, damages and expenses incurred in any way (including but not limited to that arising from negligence) in connection with any use of our reliance on			
(Vegetation Protection	lata supplied by Chenoweth Environmental Plan n Analysis September 2010) wns Regional Council 2019	ining and Landscape Architecture		
Date Generated: 2/05 Revision 1.0				
	Approx Scale @ A3: 1:500,000	Ņ		
	6 8 10 12 14 16 18 20 22 2	4 26 28 30km		
1 Wandoon 1 Wandoon Chinchille Jandowso 3 Tare 4				
L				



	Western Downs Regional Council
WESTERN DOWNS REGIONAL COUNCIL	Strategic Plan
	Access, Mobility & Infrastructure
Legend	





### Western Downs Regional Council Strategic Plan

Legend			
<u> </u>	Highway Main Road	Waterway	
	) Freight Route	Cadastre	
++++++	Railway Network	Western Downs Regional Council Boundary	
+++++	Future Rail Network	Sachar Socharj	
8	Rallway Station		
$\textcircled{\black}{\bullet}$	Airport Enterprise Area		
$\bigcirc$	Landing Ground		
*	Water Treatment Plant		
*	Sewage Treatment Plant		
*	* Waste Station		
*	* Power Station		
Major Substation			
—	Major Electricity Infrastructure High Voltage Electricity Line		
Major Electricity Infrastructure Transmission Corridor			
=	Major Gas Pipeline Major Oli Pipeline		
	Urban Area		
Western Downs Regional Council (C) The State of Queensland Department of Natural Resources and Mines (DNRM) [2019]   DISCLAIMER: Users of the information recorded in this document (the Information) accept all responsibility and risk associated with the use of the Information and should seek professional advice in relation to dealings with property.   Despite Department of Natural Resources and Mines (DNRM)'s best efforts, DNRM makes no representations or warranties in relation to the Information, and, to the extent permitted by law, exclude or limit all warranties relating to correctness, accuracy, reliability, completeness or currency and all liability for any direct, indirect and consequential costs, losses, damages and expenses incurred in any way (including but not limited to that arising from negligence) in connection with any use of our reliance on the Information.			
Base data includes data supplied by Chenoweth Environmental Planning and Landscape Architecture (Vegetation Protection Analysis September 2010)			
Copyright Western Downs Regional Council 2019 Date Generated: 2/05/2019 Revision 1.0			
Geocentric Datum of Australia 1994 (GDA94)			
2 0 2 4 6 8 10 12 14 16 18 20 22 24 26 28 30km			
1 Windoon 1 Windoon Chinchille Jandowap 3 4			

SPM-005.4