

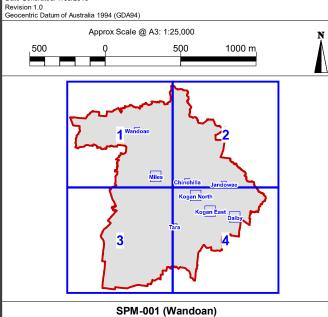
DISCLAIMER: Users of the information recorded in this document (the Information) accept all responsibility and risk associated with the use of the Information and should seek professional advice in relation to dealings with property.

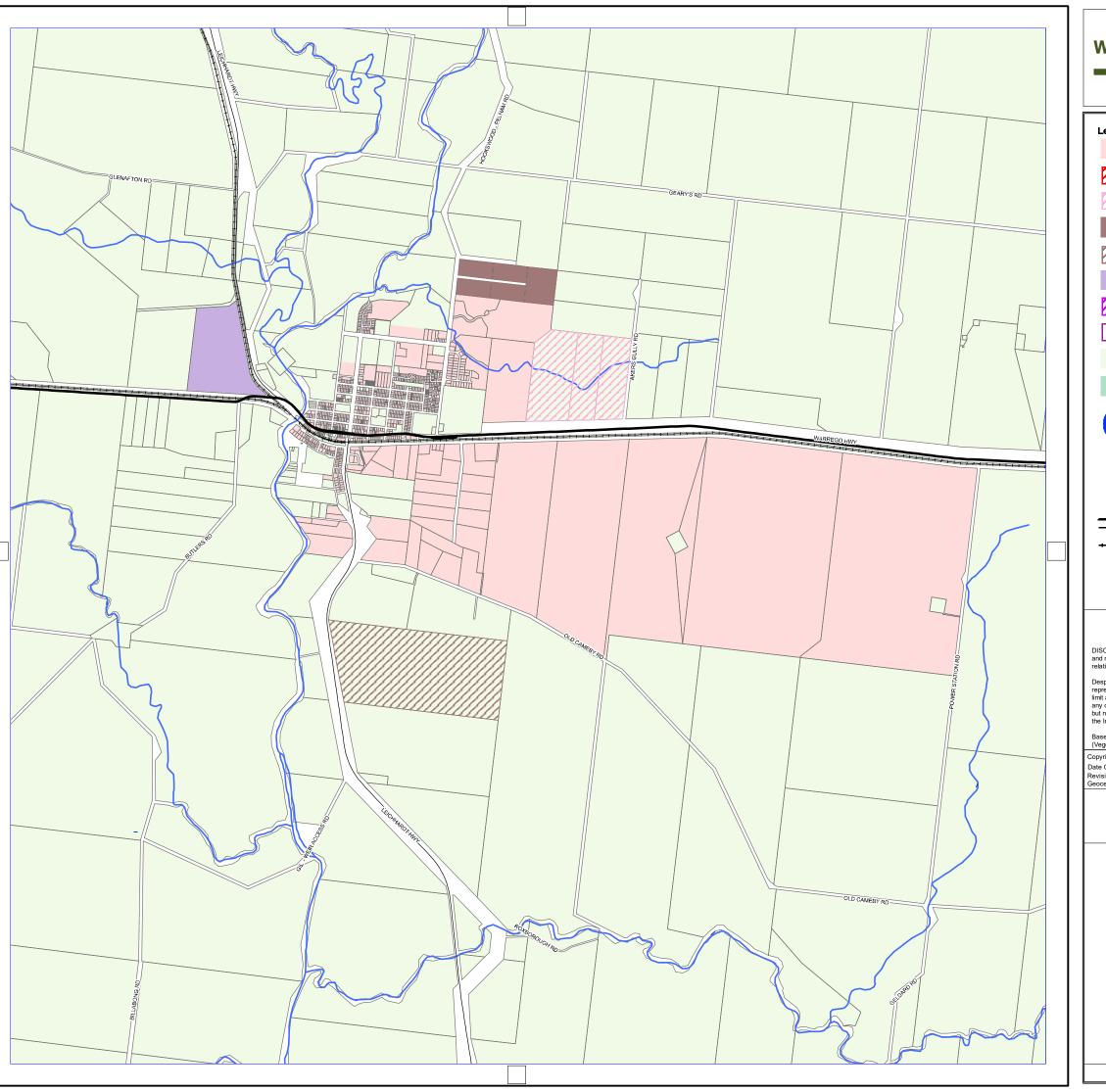
Despite Department of Natural Resources and Mines (DNRM)'s best efforts, DNRM makes no representations or warranties in relation to the Information, and, to the extent permitted by law, exclude or limit all warranties relating to correctness, accuracy, reliability, completeness or currency and all liability for any direct, indirect and consequential costs, losses, damages and expenses incurred in any way (including but not limited to that arising from negligence) in connection with any use of our reliance on the Information

Base data includes data supplied by Chenoweth Environmental Planning and Landscape Architecture (Vegetation Protection Analysis September 2010)


Copyright Western Downs Regional Council 2019

Date Generated: 7/05/2019









DISCLAIMER: Users of the information recorded in this document (the Information) accept all responsibility and risk associated with the use of the Information and should seek professional advice in relation to dealings with property.

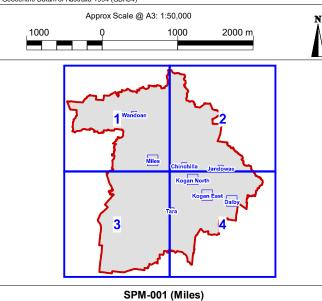
Despite Department of Natural Resources and Mines (DNRM)'s best efforts, DNRM makes no representations or warranties in relation to the Information, and, to the extent permitted by law, exclude or limit all warranties relating to correctness, accuracy, reliability, completeness or currency and all liability for any direct, indirect and consequential costs, losses, damages and expenses incurred in any way (including but not limited to that arising from negligence) in connection with any use of our reliance on the Information.

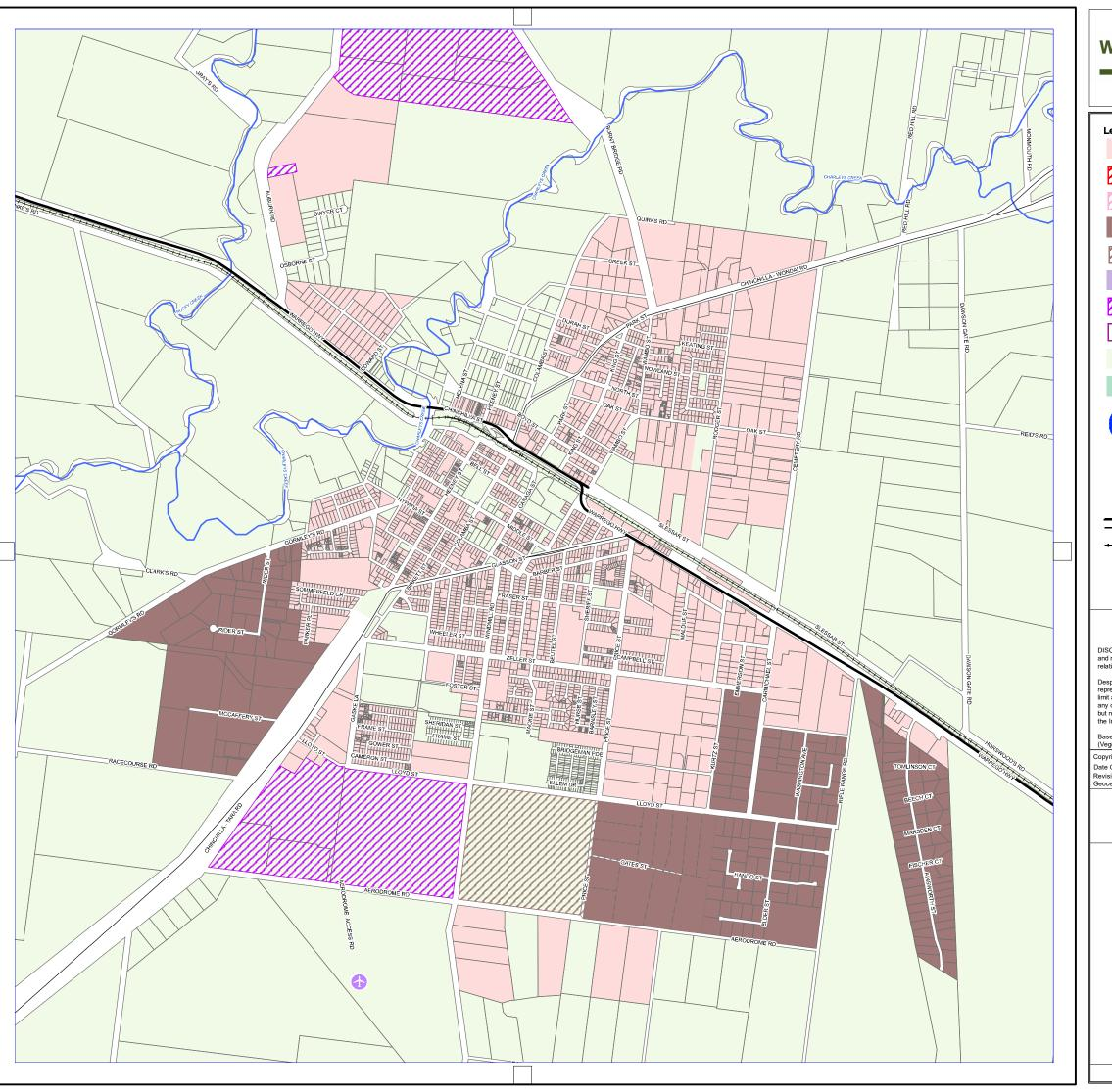
Base data includes data supplied by Chenoweth Environmental Planning and Landscape Architecture (Vegetation Protection Analysis September 2010)

Copyright Western Downs Regional Council 2019

Date Generated: 7/05/2019

Revision 1.0 Geocentric Datum of Australia 1994 (GDA94)









DISCLAIMER: Users of the information recorded in this document (the Information) accept all responsibility and risk associated with the use of the Information and should seek professional advice in relation to dealings with property.

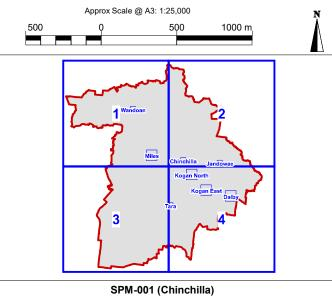
Despite Department of Natural Resources and Mines (DNRM)'s best efforts, DNRM makes no representations or warranties in relation to the Information, and, to the extent permitted by law, exclude or limit all warranties relating to correctness, accuracy, reliability, completeness or currency and all liability for any direct, indirect and consequential costs, losses, damages and expenses incurred in any way (including but not limited to that arising from negligence) in connection with any use of our reliance on the Information.

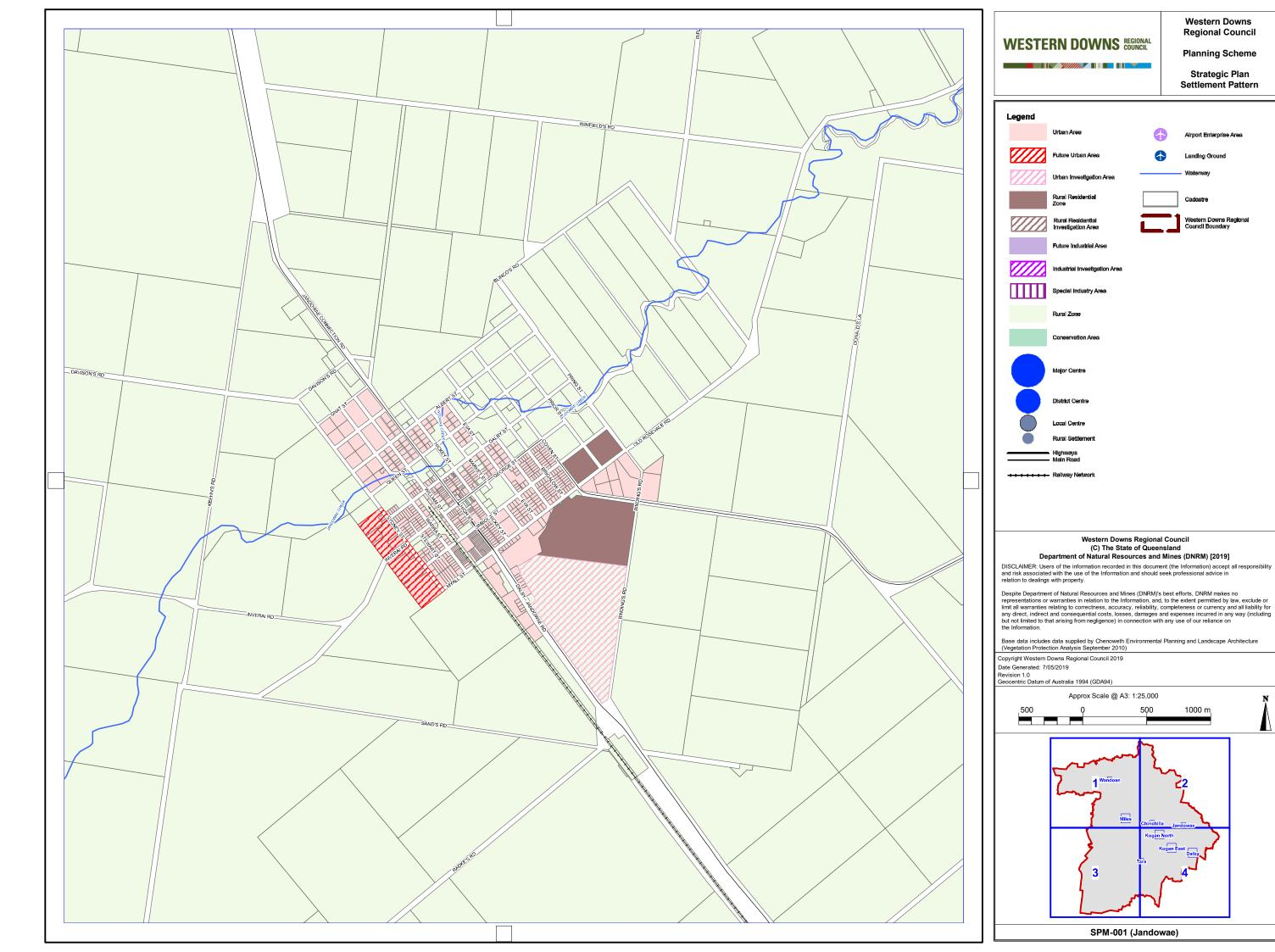
Base data includes data supplied by Chenoweth Environmental Planning and Landscape Architecture (Vegetation Protection Analysis September 2010)

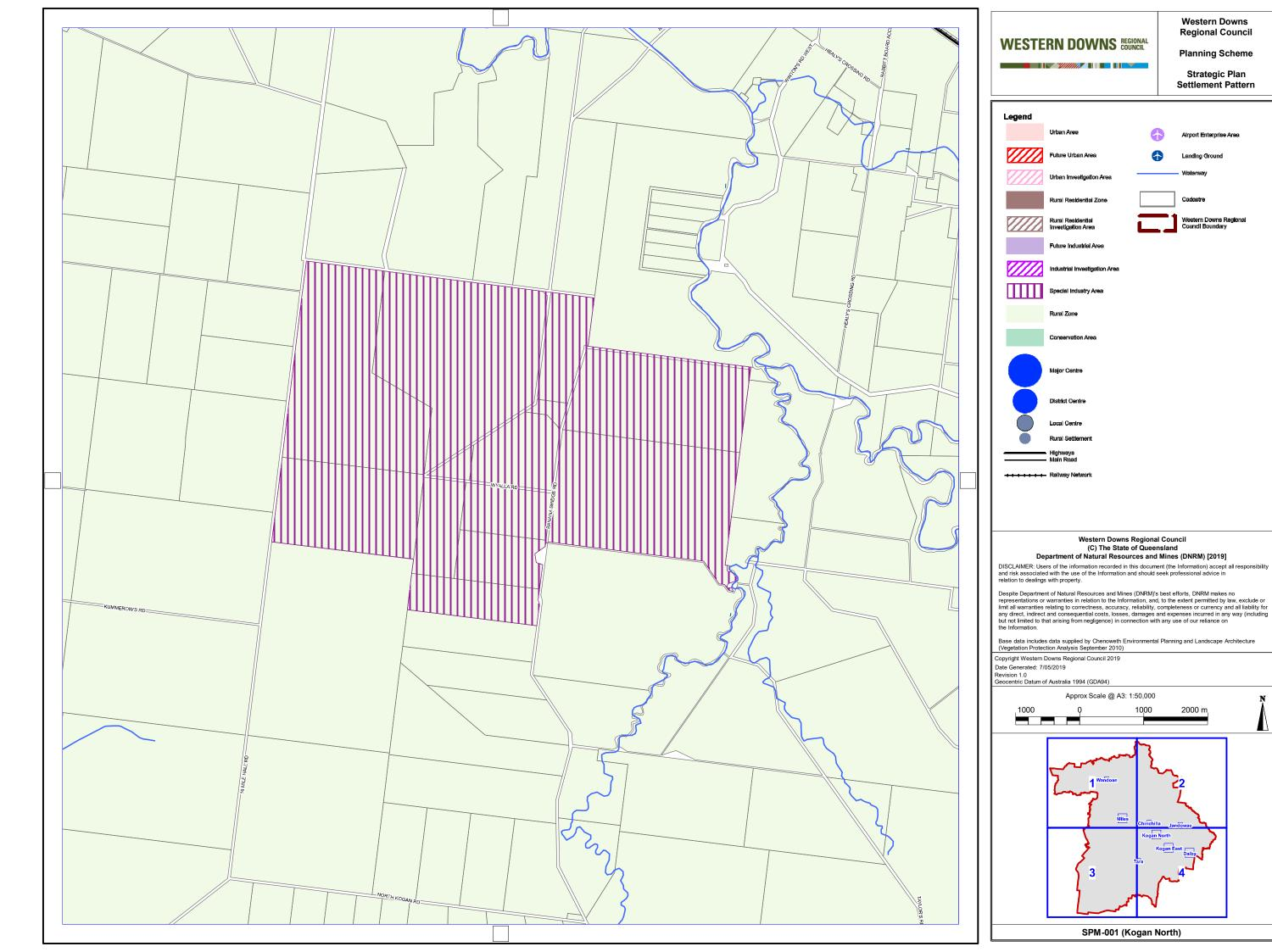
Copyright Western Downs Regional Council 2019

Date Generated: 7/05/2019

Revision 1.0 Geocentric Datum of Australia 1994 (GDA94)







Western Downs Regional Council

Planning Scheme

Strategic Plan

Airport Enterprise Area

2000 m







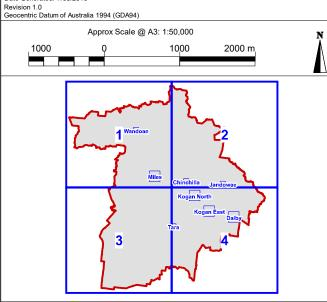
DISCLAIMER: Users of the information recorded in this document (the Information) accept all responsibility and risk associated with the use of the Information and should seek professional advice in relation to dealings with property.

Despite Department of Natural Resources and Mines (DNRM)'s best efforts, DNRM makes no representations or warranties in relation to the Information, and, to the extent permitted by law, exclude or limit all warranties relating to correctness, accuracy, reliability, completeness or currency and all liability for any direct, indirect and consequential costs, losses, damages and expenses incurred in any way (including but not limited to that arising from negligence) in connection with any use of our reliance on the Information

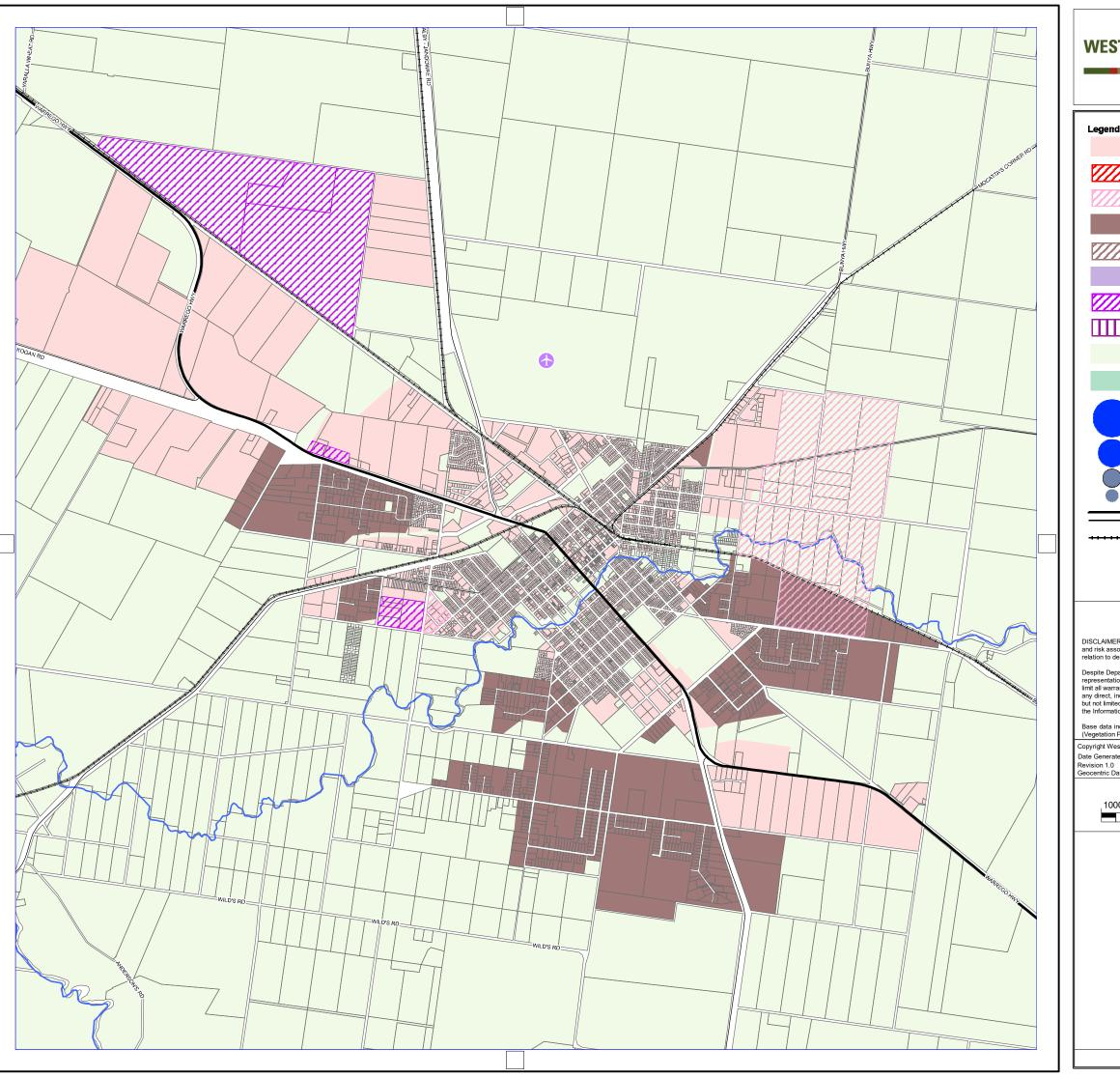
Base data includes data supplied by Chenoweth Environmental Planning and Landscape Architecture (Vegetation Protection Analysis September 2010)

Copyright Western Downs Regional Council 2019


Date Generated: 7/05/2019



SPM-001 (Kogan East)







DISCLAIMER: Users of the information recorded in this document (the Information) accept all responsibility and risk associated with the use of the Information and should seek professional advice in relation to dealings with property.

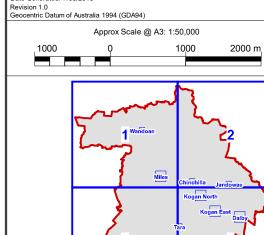
Despite Department of Natural Resources and Mines (DNRM)'s best efforts, DNRM makes no representations or warranties in relation to the Information, and, to the extent permitted by law, exclude or limit all warranties relating to correctness, accuracy, reliability, completeness or currency and all liability for any direct, indirect and consequential costs, losses, damages and expenses incurred in any way (including but not limited to that arising from negligence) in connection with any use of our reliance on the Information.

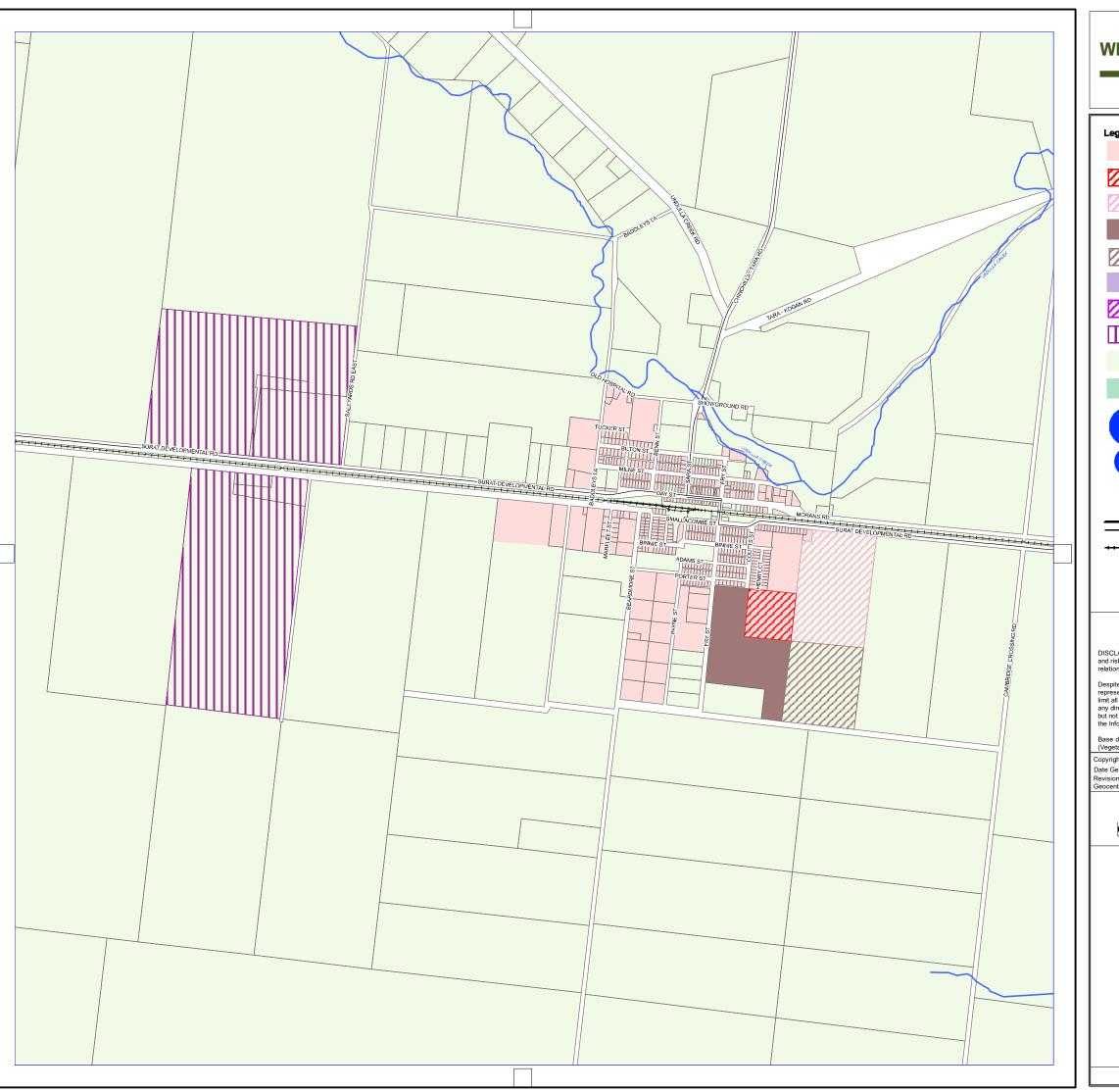
Base data includes data supplied by Chenoweth Environmental Planning and Landscape Architecture (Vegetation Protection Analysis September 2010)

SPM-001 (Dalby)


Copyright Western Downs Regional Council 2019

Date Generated: 7/05/2019









DISCLAIMER: Users of the information recorded in this document (the Information) accept all responsibility and risk associated with the use of the Information and should seek professional advice in relation to dealings with property.

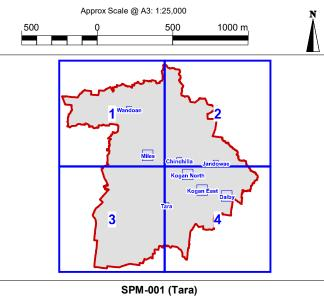
Despite Department of Natural Resources and Mines (DNRM)'s best efforts, DNRM makes no representations or warranties in relation to the Information, and, to the extent permitted by law, exclude or limit all warranties relating to correctness, accuracy, reliability, completeness or currency and all liability for any direct, indirect and consequential costs, losses, damages and expenses incurred in any way (including but not limited to that arising from negligence) in connection with any use of our reliance on the Information.

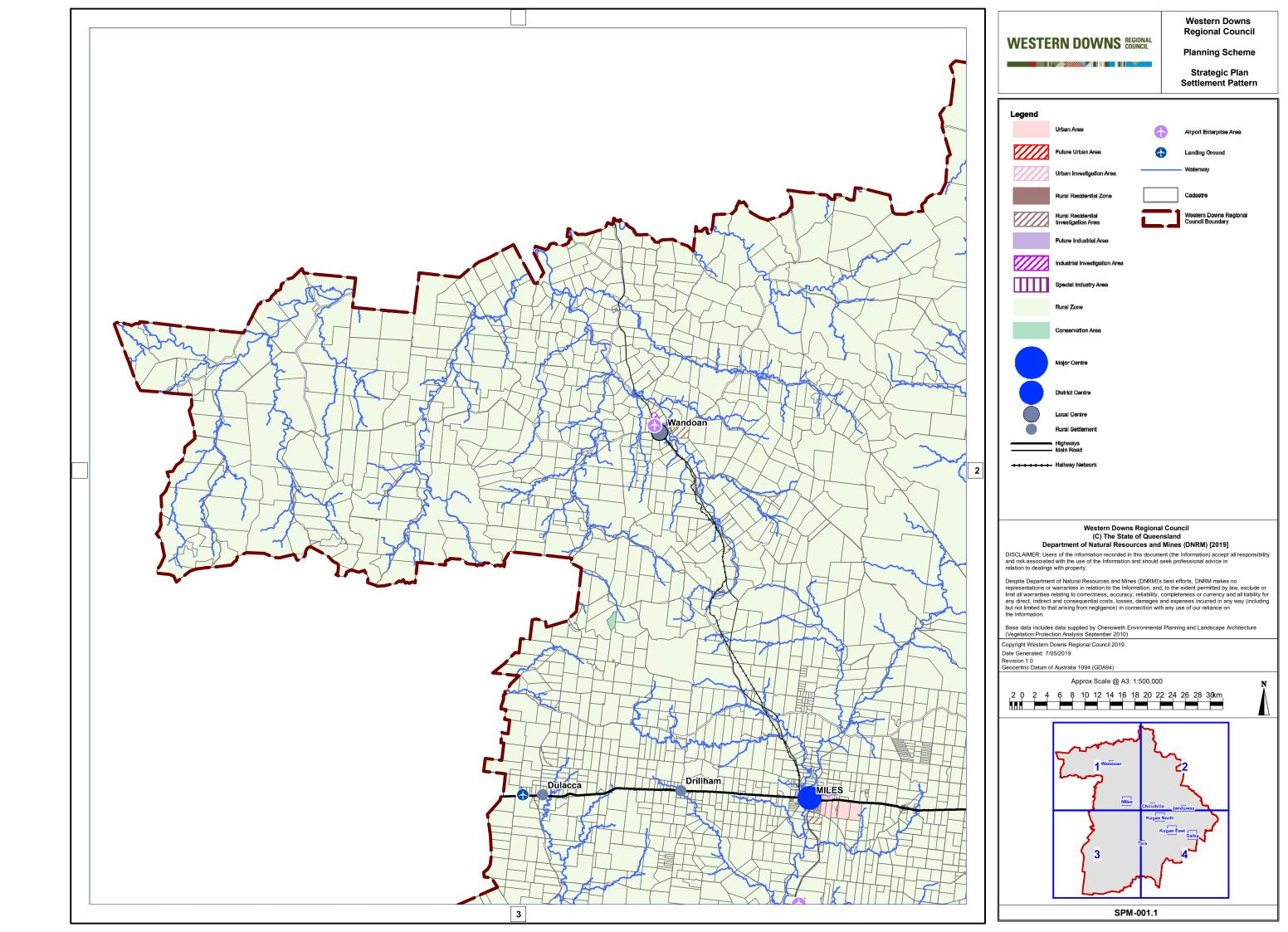
Base data includes data supplied by Chenoweth Environmental Planning and Landscape Architecture (Vegetation Protection Analysis September 2010)

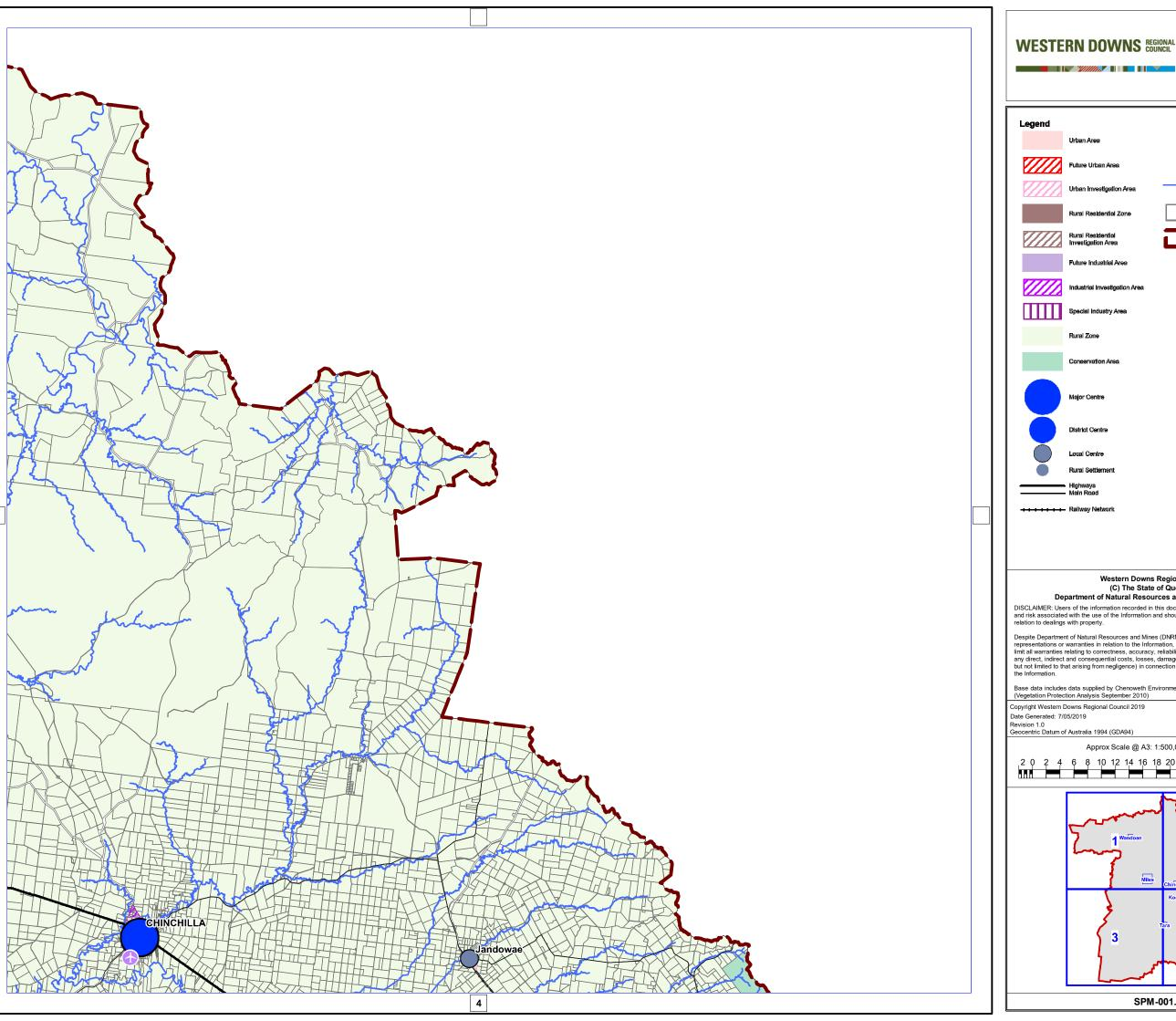
Copyright Western Downs Regional Council 2019

Date Generated: 7/05/2019


Revision 1.0 Geocentric Datum of Australia 1994 (GDA94)







Western Downs **Regional Council** Planning Scheme Strategic Plan Settlement Pattern



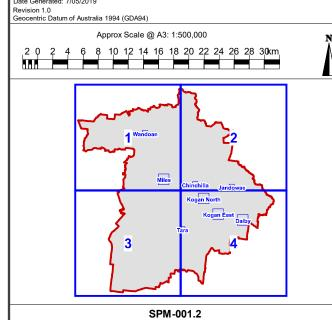
Western Downs Regional Council (C) The State of Queensland Department of Natural Resources and Mines (DNRM) [2019]

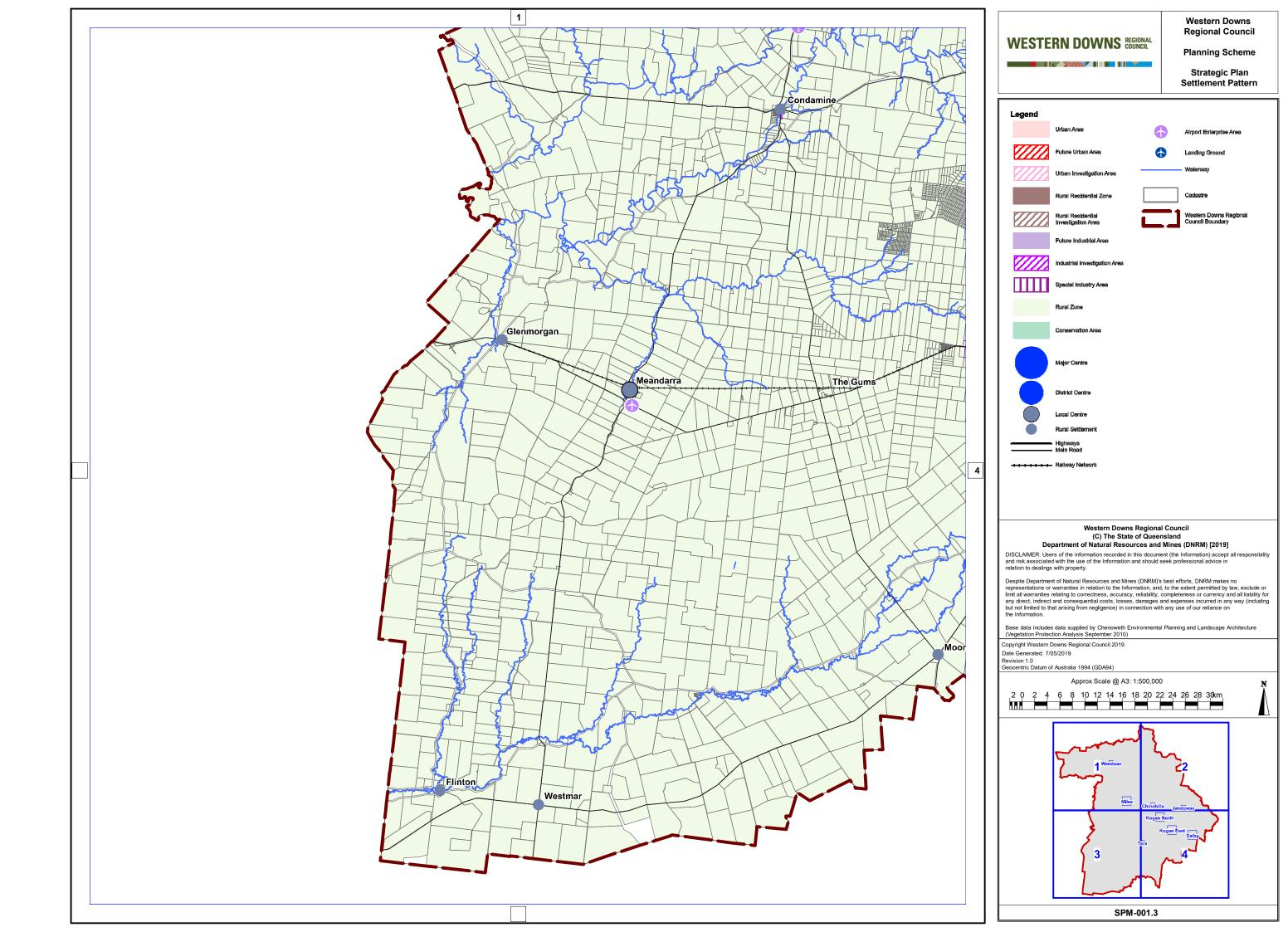
DISCLAIMER: Users of the information recorded in this document (the Information) accept all responsibility and risk associated with the use of the Information and should seek professional advice in relation to dealings with property.

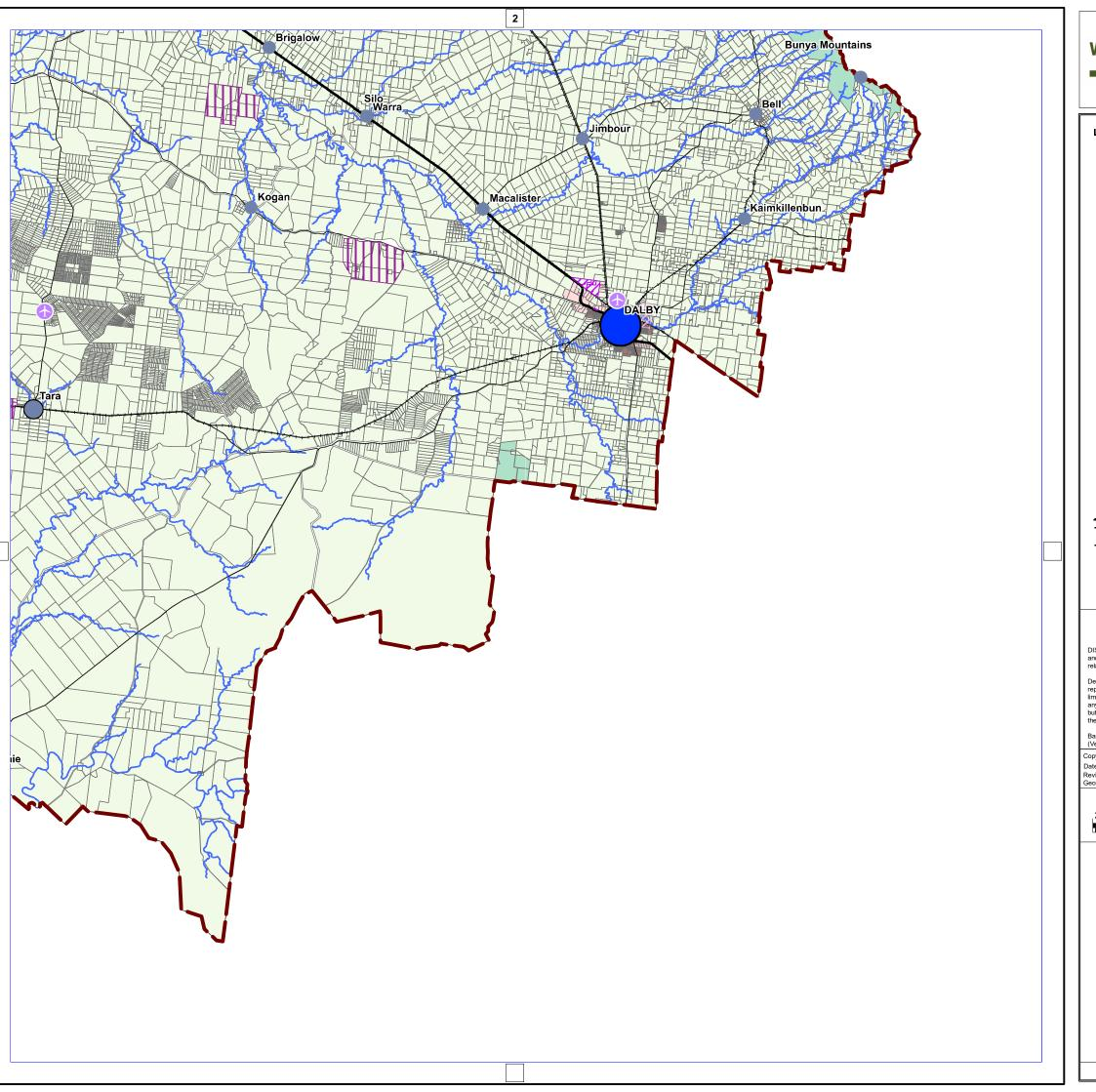
Despite Department of Natural Resources and Mines (DNRM)'s best efforts, DNRM makes no representations or warranties in relation to the Information, and, to the extent permitted by law, exclude or limit all warranties relating to correctness, accuracy, reliability, completeness or currency and all liability for any direct, indirect and consequential costs, losses, damages and expenses incurred in any way (including but not limited to that arising from negligence) in connection with any use of our reliance on the Information

Base data includes data supplied by Chenoweth Environmental Planning and Landscape Architecture (Vegetation Protection Analysis September 2010)


Copyright Western Downs Regional Council 2019











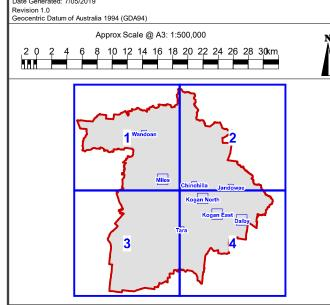
DISCLAIMER: Users of the information recorded in this document (the Information) accept all responsibility and risk associated with the use of the Information and should seek professional advice in relation to dealings with property.

Despite Department of Natural Resources and Mines (DNRM)'s best efforts, DNRM makes no representations or warranties in relation to the Information, and, to the extent permitted by law, exclude or limit all warranties relating to correctness, accuracy, reliability, completeness or currency and all liability for any direct, indirect and consequential costs, losses, damages and expenses incurred in any way (including but not limited to that arising from negligence) in connection with any use of our reliance on the Information

Base data includes data supplied by Chenoweth Environmental Planning and Landscape Architecture (Vegetation Protection Analysis September 2010)

Copyright Western Downs Regional Council 2019

Date Generated: 7/05/2019



SPM-001.4